
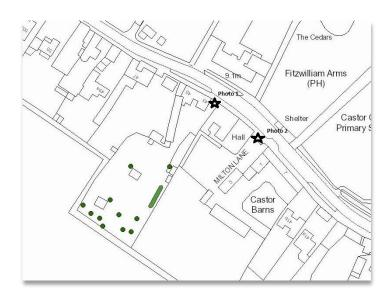
## Appendix 3

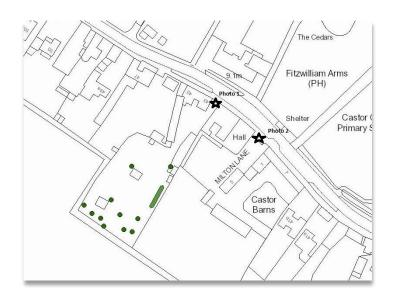
**Photo 1** from the footpath on Peterborough Road at the vehicular entrance to 43/45 Peterborough Road, showing trees or parts of trees - T.1, G.1, T.5, T.6, T.10 & T.11;





**Photo 2** on the footpath on Peterborough Road at the entrance to Milton Lane and Castor Barns, next to the Village Hall, showing trees or parts of trees - T.1, G.1, T.2, T.3, T.4, T.10 & T.11;





**Photo 3** from Port Lane off of Peterborough Road opposite The Prince of Wales Feathers, which is also a footpath which connects to the Nene Way long-distance footpath, showing trees or parts of trees - T.11, T.10, T.9, T.8, T.6 & T.4.





This page is intentionally left blank